Timing of late- to post-tectonic Sveconorwegian granitic magmatism in South Norway

TOM ANDERSEN, ARILD ANDRESEN & ARTHUR G. SYLVESTER

Andersen, T., Andresen, A. & Sylvester, A.G. 2002: Timing of late- to post-tectonic Sveconorwegian granitic magmatism in South Norway. Norges geologiske undersøkelse Bulletin 440, 5-18.

Dating of late- to post-tectonic Sveconorwegian granitic intrusions from South Norway by the SIMS U-Pb method on zircons and by internal Pb-Pb isochrons on rock-forming minerals indicates a major event of granitic magmatism all across southern Norway in the period 950 to 920 Ma. This magmatic event included emplacement of mantle-derived magma into the source region of granitic magmas in the lower crust east of the Mandal-Ustaoset shear zone, and formation of hybrid magmas containing crustal and mantle-derived components. West of the Mandal-Ustaoset shear zone, granitic magmatism started earlier, at c. 1030 Ma. A distinct group of granites, characterized by low Sr concentration and a high Rb/Sr ratio, is restricted to central Telemark, and shows evidence of involvement of a component related to the ca. 1500 Ma metarhyolite of the Telemark supracrustal sequence. Whereas one of these granites clearly belongs to the 920-950 Ma age group, two of the intrusions dated in this study (Otternes and Gunnarstul) are significantly older and may be genetically related to an earlier event of anorogenic magmatism in the region at c. 1120 to 1150 Ma.

Tom Andersen and Arild Andresen, Department of Geology, University of Oslo, PO Box 1047 Blindern, N-0316 Oslo, Norway. Arthur G. Sylvester, Department of Geological Sciences, University of California, Santa Barbara, CA 93106-9630, USA.

Introduction

Granitic intrusions in the continental crust are important indicators of tectonic regimes in the past, as well as potential sources of information on the composition and history of deep crustal protoliths. Recent studies on Sveconorwegian granites from South Norway have shed light on the timing of anorogenic and shortening stages of the evolution of this orogenic belt (Bingen & van Breemen 1998, Bingen et al. 1993), and on the nature and distribution of geochemical components in the deep crust at the end of the Sveconorwegian orogeny (Andersen et al. 1994, 2001a, Andersen 1997, Andersen & Knudsen 2000). Whereas most granitic rocks in southern Norway contain clear evidence of tectonic deformation (granitic gneiss, augen gneiss), a distinct group of granites is unfoliated or has only a weak and non-persistent foliation. These granites have anorogenic geochemical signatures, and are traditionally known as 'post-tectonic' or 'postkinematic' Sveconorwegian granites. Their Sr, Nd, Pb, and Hf isotope systematics suggest that they formed by mixing of a mantle-derived magma with regionally defined crustal components (Andersen 1997, Andersen et al. 2001a, 2002b).

In the present study, SIMS U-Pb zircon ages and internal Pb-Pb isochron ages are presented for a selection of inferred late- to post-tectonic Sveconorwegian granites from South Norway. The aim of the study has been to determine the timing of anorogenic granitic magmatism in the different parts of South Norway, and to search for evidence of inherited zircons in these granites for information about the source region of granitic magmas in the deep crust.

Geologic setting

The Precambrian areas of South Norway form part of the Southwest Scandinavian Domain of the Baltic Shield (Gaál & Gorbatschev 1987). The area of interest in this paper is restricted to the east by the Phanerozoic Oslo Rift, and to the west and northwest by the Caledonian nappes. Whereas the oldest dated rocks in South Norway west of the Oslo Rift are c. 1.60-1.66 Ga orthogneisses (Jacobsen & Heier 1975, Andersen et al. 2001b, Ragnhildstveit et al. 1994), indirect evidence from age distributions of detrital zircons in metasedimentary rocks (Knudsen et al. 1997b, Birkeland et al. 1997, Haas et al. 1999, Bingen et al. 2001) and radioisotope data from metasedimentary (Andersen et al. 1995, Knudsen et al. 1997a) and granitic rocks (Andersen et al. 1994, 2001a, Andersen 1997) point to the existence of protoliths of 1.7-1.9 Ga age, i.e. to rocks whose ages are similar to intrusions of the Transscandinavian Igneous Belt (TIB) and the Svecofennian domain of south and central Sweden (e.g. Åhäll & Larson 2000). In parts of South Norway (e.g. the Bamble and Telemark sectors, see below), the tectonometamorphic habit is largely a result of processes during the Sveconorwegian (i.e. Grenvillian) orogeny (1.2-0-9 Ga).

South Norway is a mosaic of crustal domains separated by Sveconorwegian shear zones (Fig. 1). These domains have traditionally been referred to as sectors, a non-genetic term which is retained here, in the absence of a generally accepted tectonic terrane model for the area (see discussion by Haas et al. 1999 and Andersen et al. 2001b). The mediumto high-grade metamorphic *Bamble sector* (Fig 1) consists of metasedimentary rocks and amphibolite intruded by

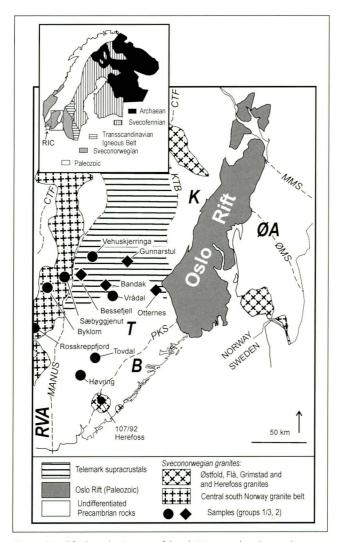


Fig. 1. Simplified geologic map of South Norway, showing main structural division of the Precambrian crust and position of intrusions sampled for dating. Sectors (large font): *B*: Bamble sector, *T*: Telemark sector, *K*: Kongsberg sector, *ØA*: Østfold-Akershus sector, *RVA*: Rogaland-Vest Agder sector. Shear zones (broken lines): PKS: Kristiandsand-Porsgrunn, MANUS: Mandal-Ustaoset, KTB: 'Kongsberg-Telemark boundary', MMS: Mjøsa-Magnor, ØMS: Ørje mylonite zone, CTF: Caledonian thrust front. Inset: Major crustal domains of the Baltic Shield. RIC: Rogaland Igneous Complex.

Sveconorwegian (1.2-0.9 Ga) gabbro, granite, and charnockite (Starmer 1985, Padget 1990, de Haas 1992, 1997). Granodioritic to tonalitic gneiss lenses having possible tectonic contacts with metasupracrustal rocks, constitute a minor but characteristic component of the Bamble sector (Andersen et al. 2001b). The *Kongsberg sector* (including the Begna sector of Bingen et al. 2001) is generally assumed to be related to the Bamble Sector (e.g. Starmer 1985 and references therein), but granodioritic to tonalitic gneiss is more abundant, especially in the southeastern part (Jacobsen & Heier 1978, Dons & Jorde 1978). The northeastern part of the Kongsberg sector is made up of poorly known gneisses, including rocks of supracrustal as well as intrusive origin, probably older than 1.6 Ga (Nordgulen 1999). The Bamble

and Kongsberg sectors are separated from the Telemark sector by a system of Precambrian ductile shear zones (PKS-KTB in Fig. 1), whose southern part (the Porsgrunn-Kristiansand shear zone, PKS) shows evidence of Sveconorwegian thrusting, (Andresen & Bergundhaugen 2001, Bergundhaugen 2002). The Telemark sector is characterized by granitic gneiss of ambiguous origin in the south (Kleppe 1980, Falkum 1998) and a well-preserved, low-grade supracrustal sequence (Telemark supracrustal rocks) to the north (Dons 1960, Sigmond et al. 1997). The oldest part of the supracrustal sequence is the c. 1.5 Ga Rjukan Group rhyolite (Dahlgren et al. 1990) that was deposited in one or more extensional basins possibly related to a Mesoproterozoic continental rift (Sigmond et al. 1997). The Mandal-Ustaoset shear zone (MANUS line) separates the Telemark sector from the Rogaland-Vest Agder sector, which consists mainly of granodioritic to granitic gneiss and foliated to massive granite, with minor amounts of metasupracrustal rocks (Sigmond 1975, 1998, Bingen et al. 1993, de Haas et al. 1999), and which contains voluminous c. 930 Ma anorogenic anorthositic and mafic intrusions (the Rogaland Igneous Complex (RIC in inset to Fig. 1), Schärer et al. 1996).

So far, four geochemically and chronologically defined associations of Sveconorwegian granitic intrusions have been recognized in South Norway. Bingen & van Breemen (1998) identified three regionally important groups of deformed granitic intrusions, the Gjerstad, Feda, and Fennefoss augen gneiss suites. The Gjerstad suite has an anorogenic geochemical character and was emplaced in the time interval 1.19 to 1.12 Ga. Gjerstad suite intrusions are present in the Bamble, Telemark, and Rogaland - Vest Agder sectors (Hagelia 1989, Kullerud & Machado 1991, Andersen et al. 1994, Zhou et al. 1995, Simonsen 1997). The c. 1.05 Ga Feda suite is restricted to the Rogaland - Vest Agder sector and consists of high-K calc-alkaline granitoids, a composition which suggests that active subduction took place off SW Norway at this time. The c. 1035 Ma Fennefoss suite in the Telemark sector has a transitional geochemical signature between orogenic and anorogenic (Bingen & van Breemen 1998).

In addition to the deformed granitoids characterized by Bingen & van Breemen (1998), massive or weakly foliated Sveconorwegian granites exist in all crustal sectors of South Norway, comprising a fourth 'suite' of intrusions (Killeen & Heier 1973, Andersen 1997, Andersen et al. 2001a). They include two large batholiths, the Østfold (or Iddefjord) granite (which is a northern extension of the Båhus Batholith of SW Sweden) east of the Oslo Rift and the Flå granite in the Kongsberg sector. Granitic intrusions also make up a large N-S trending belt west of the Mandal–Ustaoset shear zone (the 'Central south Norway granite belt' in Fig. 1), as well as numerous smaller intrusive bodies in the Telemark and Bamble sectors. Some late- to post-kinematic granites have been dated by U-Pb or Pb-Pb systematics (Båhus: 922±5 Ma, Eliasson & Schöberg 1991; Flå: 928±3 Ma, Nordgulen et al. 1997; Herefoss: 926±8 Ma, Andersen 1997; Grimstad: 989±8 Ma, Kullerud & Machado 1991; Lyngdal: 946±5 Ma; Hidra charnockite: 933±3 Ma, Farsund: 946±7 Ma, Pasteels et al. 1979), or by whole-rock Rb-Sr isochrons (e.g. Pedersen & Falkum 1975, Killeen & Heier 1975, Kleppe 1980, Pedersen & Konnerup-Madsen 2000), but several remain undated.

Material studied

The samples dated in the present study were selected from the collection of Andersen et al. (2001a); field and petrographic data on the individual samples analysed are summarized in Appendix 1. Most samples appear unfoliated on outcrop and hand-specimen scale, notable exceptions being the samples from Herefoss and Otternes. Parts of the Herefoss granite have a well-developed foliation parallel to the intrusive contacts, which has been shown to be related to flow during emplacement (Elders 1963). On the other hand, the foliation in the Otternes sample may have formed in response to tectonic deformation (see discussion below).

Based on the radioisotopic and trace element signatures of late Sveconorwegian granites from South Norway, Andersen et al. (2001a) defined three different petrogenetic groups of late- to post-tectonic granites.

Group 1: Granites belonging to this group crop out throughout South Norway, including north and central Telemark. These rocks are characterized by strontium contents above 150 ppm Sr, ⁸⁷Rb/⁸⁶Sr < 5, ⁸⁷Sr/⁸⁶Sr_{0.93Ga}< 0.710 and ε_{Nd} <0. A crustal component involved in their petrogenesis has resided in a moderately LILE-enriched environment in the continental crust since 1.7-1.9 Ga. Group 1 includes the Østfold (Båhus), Flå and Herefoss granites, the intrusions of the central-south Norway Granite Belt, and several intrusions in the Telemark sector. Samples from three intrusions from the Rogaland-Vest Agder sector (Rosskreppfjord, Byklom, Sæbyggjenut) and a sample from the Herefoss granite (Andersen 1997) have been included in the present U-Pb SIMS study. In addition, two Group 1 granites from the Telemark sector (Vehuskjerringa, Vrådal) have been dated by internal Pb-Pb isochrons.

Group 2: Granites belonging to group 2 are restricted to the central Telemark sector. They are characterized by less than 150 ppm Sr, ⁸⁷Rb/⁸⁶Sr > 5, ⁸⁷Sr/⁸⁶Sr_{0.93Ga} > 0.710 and ε_{Nd} <0. The Group 2 'Low Sr concentration' granites are, in general, spatially associated with low-Sr metarhyolite of the Telemark supracrustal sequence (e.g. Menuge & Brewer 1996); a c. 1.5 Ga crustal component with anomalously low Sr concentration has contributed to the petrogenesis of these granites (Andersen et al. 2001a). In the present study, four Group 2 intrusions (Bessefjell, Bandak, Gunnarstul, and Otternes granites) have been analysed.

Group 3: Among the intrusions studied by Andersen et al. (2001a), only one granite has a juvenile geochemical signature, suggesting insignificant contributions of old crustal material. This intrusion (the Tovdal granite) was accordingly

placed in a group of its own. It is characterized by $^{\rm 87}Sr/^{\rm 86}Sr_{_{0.93Ga}}$ < 0.705 and $\varepsilon_{_{\rm Nd}} {>} 0.$

Analytical methods

The present study is based on 5-8 kg samples of homogenous granite. The samples were crushed to a grain-size of less than 250 µm using a jaw crusher and a percussion mill. Zircons were separated from the <250 µm fraction by a combination of Wilfley-table washing, heavy liquid separation (1,1,2,2- tetrabromoethane and diiodomethane) and magnetic separation. The final, non-magnetic zircon fraction was then purified by hand picking under a binocular microscope, and selected grains were mounted on doubly adhesive tape, cast in epoxy and polished for the ion microprobe study. U-Pb dating of zircons was performed in the NORD-SIM laboratory located at the Swedish Museum of Natural History in Stockholm during 1998-2000, using a CAMECA IMS1270 ion microprobe; analytical conditions and data reduction procedures are described by Whitehouse et al. (1997, 1999). Corrections for common lead were made using measured ²⁰⁶Pb/²⁰⁴Pb ratios and present-day average crustal lead of Stacey & Kramers (1975). This correction works well for moderate common-lead levels, but becomes problematic when common-206Pb exceeds ca.2 percent of total 206Pb. U-Pb data are given in Table 1.

Additional separates of rock-forming minerals for the Pb-Pb isochron study were prepared by a combination of heavy liquid and magnetic separation, followed by hand picking. Lead was separated and analysed by methods described by Andersen (1997). Whole-rock and K-feldspar lead isotope data are taken from Andersen et al. (2001a), data are given in Table 2. All geochronological calculations have been made using Isoplot/Ex version 2.32 (Ludwig 2000). The preferred age estimate for multi-grain populations of concordant and equivalent zircons is the 'concordia age' of the population, which is a weighted average incorporating information from the 206Pb/238U and 207Pb/235U ratios in all grains (Ludwig 2000). Most of the samples have more complex zircon populations that lost lead late in the history of the sample. Such lead loss may have occurred during the Caledonian orogeny, or during the Late Paleozoic rifting event which affected the southwestern parts of the Baltic Shield or in recent time. Regression lines for zircon populations which did not give meaningful, unconstrained lower intercepts, were accordingly calculated with a forced intercept of 250 ± 250 Ma.

Results Zircons

Zircons in the study samples have moderately elongated, prismatic habits. BSE images reveal more or less strongly developed oscillatory 'magmatic' zoning (Fig. 2b,d,e), as well as more complex internal structures, suggesting the presence of different types of xenocrystic cores (Fig. 2a,c,e). Some grains also have thin, BSE-bright overgrowths (Fig. 2c) Table 1. SIMS U-Pb data on zircons.

Spot 1	²⁰⁷ Pb	±σ	²⁰⁷ Pb		206Pb		ρ	208Pb		Disc.	U	Th	Pb	Th/U		f ₂₀₆ %	²⁰⁷ Pb	±σ	²⁰⁷ Pb	±σ	206Pb	±σ	208Pb	±σ
	206Pb	%	²³⁵ U	%	²³⁸ U	%	Error	232Th on	%	%	ppm	ppm	ppm		meas.		²⁰⁶ Pb Ma	Ma	²³⁵ U Ma	Ma	238U Ma	Ma	²³² Th Ma	Ma
Tovdal n442-01a	0.07034	0.8	1.5175	16	0.15646	1.4	0.87	n.d.		0	182	23	32	0.13	35160	0.1	938	17	937	10	937	12		
n442-02a	0.07226	1.5	1.5304	2.0		1.2	0.66	n.d.		-6	249	34		0.13	10500		993	31	943	12	921	10		
n442-03a	0.07099	0.9	1.4726	1.7	0.15045	1.4	0.87	n.d.		-3	127	49	23	0.38	33370	0.1	957	18	919	10	903	12		
n442-04a	0.07082	0.7	1.5686	1.6		1.4	0.90	n.d.		0	139	39		0.28	106910		952	14	958	10	960	13		
n442-05a n442-06a	0.07070 0.06957	1.0 1.9	1.4936 1.4987	1.8		1.5	0.84	n.d.		0	79 43	18 33		0.23	>106		949	20 40	928 930	11 17	919	13		
n442-07a	0.06998	1.3	1.5066	2.0		2.6	0.92	n.d.		0	54	68		1.28	15700 15320		916 928	26	930	18	936 935	17		
n442-08a	0.06956	1.0	1.5293		0.15945		0.82	n.d.		1	84	20		0.24	>106		915	21	942	11	954	13		
Herefoss																								
n440-02a	0.07004	0.8	1.6631	1.4	0.17222	1.1	0.87	n.d.		9	124	82	27	0.67	9160	0.2	929	16	995	9	1024	10		
n440-03a	0.06858	1.1	1.5054	2.5	0.15921	2.2	0.93	n.d.		3	53	67	12	1.26	9120	0.2	886	23	933	15	952	20		
n440-04a	0.07026	0.5	1.5980	1.1	0.16496	1.0	0.91	n.d.		3	258	25		0.10	79550	0.0	936	10	969	7	984	9		
n440-04b n440-05a	0.07046	0.5	1.5694	1.1	0.16155	0.9	0.87	n.d. n.d.		1	211 76	126		0.60	52300 22330	0.0	942 905	11 23	958 953	7 14	965 974	8 18		
n440-06a	0.06953	1.0	1.5340		0.16002	1.3	0.87	n.d.		2	83	59		0.71	20710	0.1	914	20	944	10	957	11		
n440-09a	0.07079	1.0	1.4766	1.9	0.15127	1.7	0.89	n.d.		-2	57	21	10	0.37	19150	0.1	951	21	921	12	908	14		
n440-10a	0.07072	1.6	1.5969	2.7	0.16377	2.2	0.87	n.d.		0	26	36	6	1.36	9590	0.2	949	33	969	17	978	20		
n440-11a	0.07072	1.8 1.3	1.5518	3.0		2.4	0.80	n.d.		0	28	35	6	1.27	>1e6	0.0	949	37	951	19	952	21		
n440-12a	0.07062	1.5	1.5350	2.3	0.15765	1.9	0.83	n.d.		0	72	82	16	1.14	68120	0.0	946	27	945	14	944	17		
Høvring																								
n716-01a	0.06835	1.8	1.3374	2.6		1.9	0.73		4.1	-3	135	139	27	1.03	1970	1.0	879	37	862	15	855	15	860	35
n716-02a n716-04a	0.09160	0.5 2.3	2.5700 1.3287	2.0 3.0	0.20350 0.13744	1.9 1.9	0.96	0.06453 0.04329	4.0 4.0		319 116	105 117	78 22	0.33	3028 923	0.6	1459 932	10 47	1292 858	15 17	1194 830	21 15	1264 857	48 34
n716-05a	0.07085	1.2	1.3622	2.3	0.13946	1.9	0.85	0.04329	3.9		461	422	89	0.91	923	2.0	952	25	873	13	842	15	945	36
n716-06a	0.07099	0.6	1.4575	2.0		1.9	0.95	0.04561	4.0		259	84	45	0.33	13965	0.1	957	13	913	12	895	16	901	35
Sæbyggjenut																								
n447-01a	0.07029	1.3	1.4867	2.1	0.15340	1.7	0.93	n.d.		0	231	217	49	0.94	3460	0.5	937	27	925	13	920	14		
n447-03a	0.07208	2.6	1.5363	4.4	0.15458	3.5	0.82	n.d.		0	30	31	6	1.05	>106	0.0	988	52	945	27	927	30		
n-705-01a	0.07293	1.5	1.5240		0.15156	3.0	0.89	0.04672	7.1	-11	39	36	8	0.94	4205	_	1012	31	940	21	910	25	923	64
n705-02a n705-03a	0.06715	2.3	1.3094 1.3488	3.8 3.4	0.14141 0.14076	3.0 3.1	0.79	0.04262	7.0 7.0	-8	57 117	50 110	11 23	0.88 0.94	2948 7042	0.6	843 913	48 30	850 867	22 20	853 849	24 24	844 890	58 61
n705-05a	0.07204	2.3	1.3657	3.8	0.13749	3.0	0.79	0.04183	7.1	-17	134	108	24	0.81	1386	1.4	987	46	874	22	830	23	828	58
n705-06a	0.06838	2.0	1.2305	3.6	0.13051	3.0	0.83	0.04121	7.0	-11	80	89	15	1.10	3663	0.5	880	42	815	21	791	22	816	56
n705-07a	0.07108	1.5	1.3814	3.4	0.14095	3.0	0.89	0.04425	6.9	-12	176	180	34	1.02	9107	0.2	960	31	881	20	850	24	875	59
Rosskreppfjord																								
n443-01a	0.07321	1.1	1.7126	2.3	0.16965	2.0	0.97	n.d.		0	265	24	50	0.09	1880	1.0	1020	22	1013	14	1010	19		
n443-02a	0.06514	0.9	0.8951	1.2	0.09966	0.8	0.81	n.d.		-21	2191	935	263	0.43	3460	0.5	779	19	649	6	612	5		
n443-03a n443-03b	0.07394 0.07349	0.7	1.7394	1.4	0.17062 0.16877	1.2	0.87	n.d. n.d.		0	151 154	89 109	32 33	0.59	>106 29260	0.0	1040 1028	14 16	1023 1012	9 10	1016	11 12		
	0.07549	0.0	1./102	1.5	0.10077	1.5	0.00	n.u.		0	154	109	22	0.71	29200	0.1	1020	10	1012	10	1005	12		
Byklom	0.07050							~ 7				-		1 00				-						
n441-01a n441-02a	0.07259 0.07330	1.4 1.4	1.6806	3.6	0.16791 0.15900	3.3	0.92	n.d.		0 -5	40 96	79 177	11 25	1.98 1.83	>1e6 33320	0.0	1003 1022	28 28	1001 973	23 13	1001 951	31 14		
n441-04a	0.07168	0.7	1.7103	1.3	0.17306	1.2	0.88	n.d.		3	119	75	26	0.63	88420	0.0	977	13	1012	9	1029	11		
n441-06a	0.07106	0.8	1.6332		0.16669	0.7	0.94	n.d.		2	444	925	127	2.08	5420	0.3	959	16	983	6	994	6		
n441-08a	0.07257	2.4	1.5920	3.2	0.15911	2.0	0.86	n.d.		-2	61	108	16	1.78	2200	0.8	1002	49	967	20	952	18		
n441-09a	0.07119	1.1	1.6146	1.9	0.16450	1.6	0.91	n.d.		0	152	269 541	40	1.77	11230	0.2	963	22	976	12	982	15		
n441-10a n441-11a	0.07199	1.5 1.9	1.5254 1.6298	1.9 3.0	0.15369 0.16392	1.2	0.92	n.d.		-5 0	318 41	541	80 10	1.70	1150 7400	1.6	986 989	30 40	941 982	12 19	922 979	10 20		
n441-12a	0.07274	1.2	1.5970		0.15922	1.3	0.73	n.d.		-3	141	150	31	1.07	55680	0.0	1007	25	969	11	952	11		
n441-13a	0.07310	3.8	1.6260		0.16132	1.7	0.73	n.d.		-2	409	860	113	2.10	3960	0.5	1017	77	980	26	964	15		
Bessefjell																								
n448-01a	0.06937	0.9	1.5944	1.6	0.16669	1.4	0.88	n.d.		7	94	137	23	1.47	34900	0.1	910	18	968	10	994	13		
n448-02a	0.07127	1.3	1.6477	2.6	0.16767	2.3	0.90	n.d.		0	72	72	17	1.01	17230	0.1	965	26	989	17	999	21		
n448-02b	0.07096	0.7	1.5454		0.15795	1.5	0.93	n.d.		0	247	191	50	0.77	42300	0.0	956	14	949	10	945	13		
n448-04a	0.07048	2.3	1.4520		0.14942 0.10679	2.5	0.92	n.d.		0 -22	47 270	49 115	10	0.43	3210 5970	0.6	942 860	48 45	911 702	20	898 654	21 14		
n448-08a n448-10a	0.06771	1.2	0.9970		0.15191	1.5	0.90	n.d.		-22	183	156	37	0.45	>106	0.0	946	24	922	12	912	13		
n448-12a	0.06398	1.0	0.6295		0.07136	1.1	0.90	n.d.		-40	2101	811	181	0.39	4100	0.5	741	21	496	6	444	5		
Bandak																								
n708-01a	0.08800	1.0	2.3404	3.2	0.19290	3.0	0.95	0.05160	7.2	-19	1359	625	317	0.460	689	2.72	1382	20	1225	23	1137	31	1017	71
n708-02a	0.08593	0.4	2.0681		0.17455	3.0	0.99	0.05156	6.8	-24	2029	679	420	0.335	4490	0.42	1337	8	1138	21	1037	29	1016	68
n708-03a	0.08470	0.5	1.7917	3.1	0.15343	3.0	0.99	0.04923	6.8	-32	1835	349	323	0.190	5350	0.35	1309	9	1042	20	920	26	971	65
n708-04a	0.06346	0.7	0.7600		0.08686	3.1		0.01086	7.6	-27	5312	1122	503	0.211	1140		724	16	574	14	537	16	218	16
n708-05a n708-06a	0.06356	0.9	0.7684 0.6840	3.2 3.1	0.08768	3.0 3.0	0.96	0.01661 0.02325	8.9 7.4	-27 -22	5723 11600	790 875	547	0.138	673 1623		727	19 10	579 529	14 13	542 504	16 15	333	30 34
n708-06a	0.06103	1.1	2.1305		0.08129	3.1		0.02323	7.4	-32	1720	1161	352	0.675	935	2	640 1438	20	1159	23	1015	29	464 547	40
n708-08a	0.09331	0.9	3.1292		0.24321	3.0		0.06905	7.1	-7	724	363	218	0.501	1545		1494	18	1440	25	1403	38	1350	92
n708-09a	0.07404	0.6	0.9796	3.1	0.09596	3.0	0.98	0.02715	6.8	-45	2666	1385	312	0.520	1819		1043	12	693	15	591	17	541	37
n708-10a	0.08105	1.1	1.0710	3.4	0.09584	3.2	0.95	0.01861	7.6	-54	1981	1649	236	0.833	808	2.31	1223	21	739	18	590	18	373	28
Gunnarstul																								
n449-01a	0.07735		2.0557		0.19276	0.8	0.97	n.d.		0	1318	850	325	0.64	2330	0.8	1130	7	1134	6	1136	8		
	0.07703	0.4	2.0725		0.19514	1.0	0.96	n.d.		1	754	766	199	1.02	11420	0.2	1122	7	1140	7	1149	10		
	0.07828	1.0	2.0054		0.18581	0.7	0.82	n.d.		-4 -4	970	675	235	0.70	1090	1.7	1154	20	1117	8	1099	7		
	0.07928	0.7	2.0605 1.9603		0.18850 0.18310	1.1 1.3	0.90	n.d. n.d.		-4	812 272	501 94	192 59	0.62	2090 1670	0.9	1179 1138	14 28	1136 1102	9	1113	11 13		
	0.07763	1.2	2.0132		0.18584	1.7	0.98	n.d.		-3	156	63	34	0.33	30600	0.1	1161	23	1120	13	1084	17		
n449-07a	0.07730	2.2	1.9913		0.18683	2.2	0.98	n.d.		0	152	55	34	0.36	3840	0.5	1129	43	1113	21	1104	22		
n449-08a																0.0								
n449-08a Otternes	0.07245	0.5	1.2879	0.8	0.12892	0.7	0.98	n.d.		-22	2738	1200	427	0.44	2080	0.9	999	10	840	5	782	5		
n449-08a Otternes n450-02a n450-03a	0.07565	1.4	1.4580	1.8	0.13979	1.1	0.97	n.d.		-22 -22	2738 1437	1200 904	427 246	0.44	2080 1170	0.9 1.6	999 1086	10 28	840 913	5	782 843	5 9		
n449-08a Otternes n450-02a n450-03a n450-04a				1.8 1.0																				

Table 2. Lead isotope data for minerals and whole-rocks.

206	Pb/204Pb	2 σ ²⁰	⁷ Pb/ ²⁰⁴ Pb	2 σ 200	⁸ Pb/ ²⁰⁴ Pb	2σ
Byklom 0	83096-3					
Biotite	17.819	0.020	15.546	0.021	50.803	0.081
Magnetite	17.515	0.014	15.475	0.018	40.348	0.064
Apatite	24.830	0.020	16.046	0.019	46.044	0.073
Titanite	46.959	0.037	17.614	0.021	54.026	0.086
K-feldspar	16.772	0.013	15.429	0.018	36.415	0.058
Whole-rock ¹	17.308	0.014	15.502	0.019	39.874	0.062
Rosskreppfjo	rd 080296-	4				
Titanite	493.1	0.4	50.17	0.07	210.36	0.37
Hornblende	21.629	0.020	15.808	0.022	37.636	0.067
Magnetite	21.251	0.019	15.845	0.022	41.255	0.073
Whole-rock ¹	19.880	0.016	15.694	0.019	38.966	0.061
Vrådal (81696-1					
Biotite	19.635	0.018	15.619	0.021	40.450	0.07
Magnetite	20.994	0.019	15.719	0.021	40.223	0.071
Apatite	19.527	0.018	15.619	0.021	40.313	0.07
K-feldspar	16.717	0.015	15.383	0.015	36.173	0.015
Monazite	127.2	0.5	23.194	0.086	1312	5
Whole-rock ¹	17.478	0.014	15.506	0.019	37.674	0.059
Vehuskjerring	ga 072406-	.1				
Biotite	20.620	0.016	15.682	0.019	40.429	0.063
Pyrite	19.209	0.015	15.609	0.019	39.210	0.061
Apatite	29.814	0.023	16.331	0.020	51.827	0.08
Titanite	211.8	0.2	29.002	0.035	236.2	0.4
K-feldspar	17.047	0.014	15.409	0.020	36.451	0.06
Whole-rock ¹	18.734	0.015	15.565	0.019	38.169	0.060

:Data from Andersen et al. (2001a)

and embayments (Fig. 2b). The zircons from the Tovdal granite (Fig. 2d) have more elongated, slender prismatic habits, with less complex zoning patterns than zircons from any of the other granites, and they lack cores. The most frequent type of core has near-euhedral shapes, well-developed internal oscillatory zoning (Fig. 2a, c), and is discordantly overgrown by the enclosing grains. These cores lack abraded surfaces and lack evidence of strong metamictization. Cores of this type are typical in most of the Group 1 granites; the examples shown in Fig. 2 come from Herefoss (Fig. 2a) and Rosskreppfjord (Fig. 2c). Other cores are heterogeneous, fractured, and more or less metamict (Fig. 2e). The example in Fig. 2e comes from the Sæbygjenut granite (Group 1 intrusion from the Rogaland-Vest Agder sector), but similar cores are abundant in the Group 2 granites as well.

U-Pb data

Group 1 and 3 intrusions. Five concordant zircons and one weakly inversely discordant zircon from the Tovdal granite give a concordia age of 940 \pm 10 Ma (Fig. 3a). Two normally discordant (3 and 6 %) grains give higher ages, but still within uncertainty of the concordia age. A regression line calculated for all zircons together gives an upper intercept age of 947 +21/-17 Ma, assuming a forced lower intercept at 250 \pm 250 Ma. We believe the concordia age (940 \pm 10 Ma) is

the best estimate of the emplacement age of the Tovdal granite.

Of 14 grains analysed from the Herefoss granite, four were discarded because of high contents of common lead. The remaining 11 grains define a regression line with an upper intercept of 920 +16/-27 Ma (forced lower intercept, Fig. 3b). This age is indistinguishable from the internal Pb-Pb lead isochron age of 926 \pm 8 Ma reported by Andersen (1997), which is regarded as the best estimate of the emplacement age. Apparently xenocrystic cores (Fig. 2a) cannot be distinguished from the bulk of the zircon fraction in terms of U-Pb systematics.

Four discordant zircons from the Høvring granite yield an age of 971 +63/-34 Ma, assuming lead loss at 250 ± 250 Ma (Fig. 2c). This age is indistinguishable from a Rb-Sr wholerock isochron age of 945 \pm 53 Ma reported by Pedersen (1981) and Pedersen & Konnerup-Madsen (2000). A single, strongly discordant but distinctly older grain lies on a discordia line to an upper intercept at 2082 +340/-200 Ma (assuming lower intercept at 971 Ma) and must have been inherited from an Early Proterozoic source.

Among the intrusions from the Rogaland-Vest Agder sector, the Sæbyggjenut granite gives an upper intercept age of 959 +50/-32 Ma, based on seven concordant to normally discordant zircons and a forced intercept at 250 ± 250 Ma (Fig. 3d). Two additional analyses were discarded due to high common lead contents. Three of the four zircons analysed from the Rosskreppfjord intrusion are concordant at 1020 Ma, but with a high MSWD. The fourth zircon is strongly discordant, a regression line gives an upper intercept of 1036+23/-22 Ma with a Paleozoic unconstrained lower intercept (Fig. 3e); this is regarded as the best estimate of the emplacement age. The Byklom intrusion gives an upper intercept age indistinguishable from Sæbyggjenut, which may be given as 979 +9/-12 Ma, with a negative intercept, or 970 +14/-18 Ma with a forced intercept (Fig. 3f). The former is accepted as the best estimate of its emplacement age.

Group 2 granites. The Bessefjell granite was dated by a Rb-Sr whole-rock isochron to 904 \pm 16 Ma (Killeen & Heier 1975, recalculated using λ^{87} Rb=1.42 x 10⁻¹¹ a⁻¹). Seven zircons, ranging from concordant to 40 % discordant define a regression line with intercepts at 209 Ma and 940 \pm 19 Ma (Fig. 4a), which is regarded as the emplacement age.

The Bandak granite (Fig. 4b) has a zircon population dominated by zircons whose data plot along a poorly defined lead-loss line from an upper intercept at c. 1500 Ma to a Paleozoic lower intercept. Some grains fall to the left of this line, indicating additional lead loss, or growth of new zircon in Sveconorwegian time. Two of these plot near a possible lead-loss line from a late Sveconorwegian upper intercept, suggesting that crystallization of new zircon in Sveconorwegian time did actually take place. The Bandak granite was dated by a Rb-Sr whole-rock isochron age of 1002 \pm 76 Ma (MSWD=0.57, ⁸⁷Sr/⁸⁶Sr_i = 0.765 \pm 0.021) by

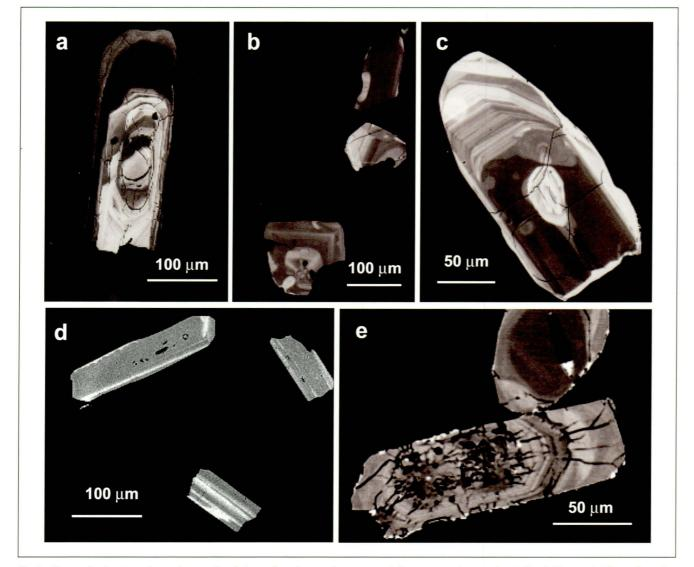


Fig. 2. Electron backscatter photomicrographs of zircons from late- and post-tectonic Sveconorwegian granites in South Norway. (*a*) Zircon from the Herefoss granite, containing an apparent xenocrystic core. Both core and enclosing grain have oscillatory magmatic zoning. Ages of zircon cores in the Herefoss granite are indistinguishable from enclosing zircon. (*b*) Fragments of zircons from Byklom granite, characterized by zircons with simple magmatic zoning and absence of cored grains. Lowermost grain has a small, BSE-bright embayment (bottom left), probably due to late- or post-magmatic hydrothermal alteration. (*c*) Zircon from Rosskreppfjord granite, with magmatic zoning and a thin BSE-bright overgrowth. BSE-bright central area is part of the magmatic zoning and not a xenocrystic core. BSE-bright rim is too thin for dating and probably formed by late- or post-magmatic hydrothermal alteration. (*d*) One terminated zircon and two fragments from Tovdal granite. Zircons from this sample differ from all others studied by a more slender habit, simple magmatic zoning with few zones, and absence of xenocrystic cores. (*e*) Two zircons from Sæbyggjenut granite, illustrating two morphological types in this granite: One type (upper grain) is internally homogeneous or lacks magmatic zoning. This particular grain contains a low-atomic number inclusion (BSE dark). The other type (lower grain) contains a heterogeneous, fractured and partly metamict core. White spots at grain surfaces and along fractures are parts of the gold coating which could not be removed by polishing after the SIMS session.

Kleppe (1980). Its Sveconorwegian Sr, Nd and Pb isotope composition resembles the other Sveconorwegian Group 2 granites and is distinct from that of the Mid Proterozoic Tinn granite (Andersen et al. 2001a). A population of undated single zircons give hafnium isotope model ages similar to those observed in other Group 2 granites (Andersen et al. 2002b). The Bandak granite is thus interpreted as a Sveconorwegian granite which has suffered heavy contamination by Mid Proterozoic crustal material, at least locally. The zircons analysed in the present study do not give new information on its emplacement age. Seven zircons from the Gunnarstul granite, ranging from concordant to 4 % discordant, give upper intercept ages of 1133 +6/-6 Ma with no defined lower intercept, or 1134 \pm 21 Ma with a forced intercept at 250 \pm 250 Ma (Fig. 4c). An early Sveconorwegian age is also obtained from the Otternes granite, where six variably discordant zircons define a poorly defined regression line with a model 2 (Ludwig 2000) age of 1233 \pm 90 Ma (Fig. 4d).

²⁰⁸Pb/²³²Th ratios were only reported in analyses done in 2000. Data for the Høvring, Sæbyggjenut, and Bandak granites are presented in Table 1. ²⁰⁸Pb/²³²Th ages are, in general,

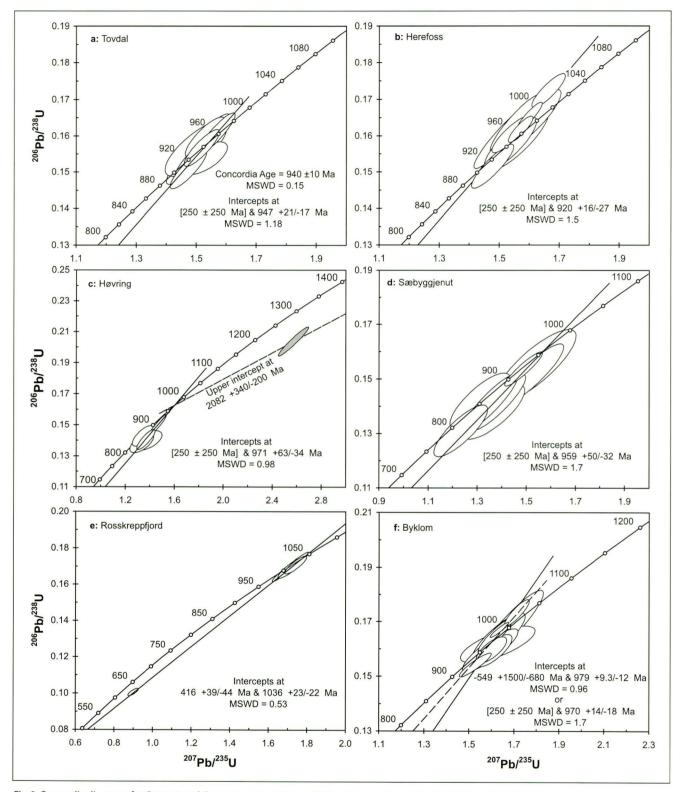


Fig. 3. Concordia diagrams for Group 1 and Group 3 granites. Single SIMS spot analyses are plotted with 2 σ error ellipses.

indistinguishable from the corresponding ²⁰⁶Pb/²³⁸U ages. Some of the grains from the Bandak granite have significantly lower ²⁰⁸Pb/²³²Th ages, however, which is a characteristic feature in zircons that have lost a significant amount of their lead in a late event (e.g. Andersen 2002).

Lead isochrons

Lead isotope data for rock-forming minerals and their corresponding whole-rocks are given in Table 2, and isochron diagrams are shown in Fig. 5. None of the study samples has a perfect fit to mineral isochrons; ages have therefore been cal-

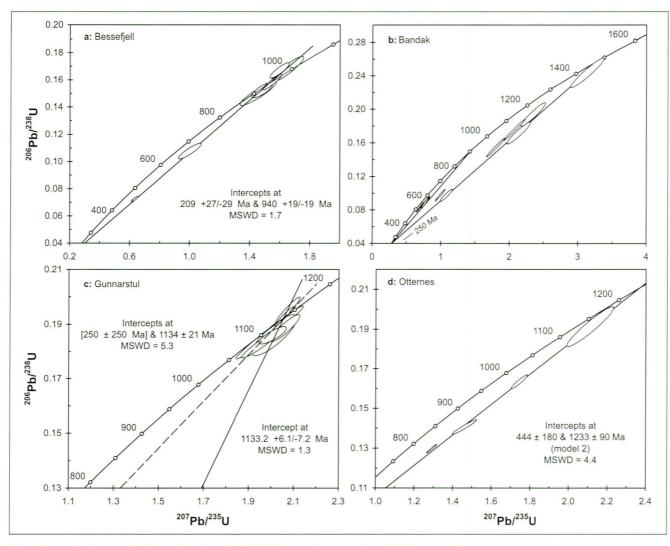


Fig. 4. Concordia diagrams for Group 2 granites. Single SIMS spot analyses are plotted with 2 σ error ellipses.

culated using Model 2 of Isoplot (Ludwig 2000), which assigns equal weight and uncorrelated errors to all points. Three of the four isochrons in Fig. 5 (i.e. Fig. 5b,c,d) are strongly controlled by a single, highly radiogenic mineral, which is titanite in the case of the Byklom, Rosskreppfjord, and Vehuskjerringa granites, and monazite in the Vrådal granite. The Byklom granite (Fig. 5a) has less total spread in lead isotope composition than the other three samples, and both apatite and titanite have moderately high radiogenic compositions. The age calculated from the line (983±68 Ma) has a large uncertainty, reflecting the moderate spread, but it agrees with the 980±18 Ma SIMS zircon U-Pb age (Fig. 3f). The Rosskreppfjord granite has a larger internal spread in radiogenic isotope composition; the age of 1009 ± 10 Ma is heavily controlled by titanite at ²⁰⁶Pb/²⁰⁴Pb=493 (Fig. 5b), and agrees within uncertainty with the SIMS U-Pb age (Fig. 3e). The magnetite falls slightly off the isochron line. It should be noted that a K-feldspar separate was not analysed from this granite.

The agreement between U-Pb zircon and Pb-Pb mineral

isochron ages for the Byklom and Rosskreppfjord granites is good, suggesting that an internal Pb-Pb isochron based on rock-forming minerals may in fact give a good representation of the emplacement age of a granite, in cases where no metamorphic recrystallization has taken place. Where a granite has been metamorphosed, a Pb-Pb mineral isochron probably reflects the metamorphic recrystallization age, however, rather than the emplacement age (e.g. Andersen et al. 2002a).

Zircon U-Pb ages are not available from the Vrådal and Vehuskjerringa granites, which are Group 1 intrusions from central Telemark. The Vrådal intrusion (Sylvester 1964, 1998) gives a Pb-Pb isochron age of 939 ± 20 Ma (Fig. 5c), based on seven points, but which is largely controlled by radiogenic monazite. Kleppe (1980) reported a Rb-Sr whole-rock isochron age of 895±38 for the Vrådal intrusion, whereas Sylvester (1964) published mineral Rb-Sr ages at 877±27 and 908±20 Ma (recalculated to λ^{87} Rb =1.42 x 10⁻¹¹ a⁻¹). The present Pb-Pb isochron age of 939 ± 20 Ma is assumed to be the best estimate of the intrusion's age. The Vehuskjerringa

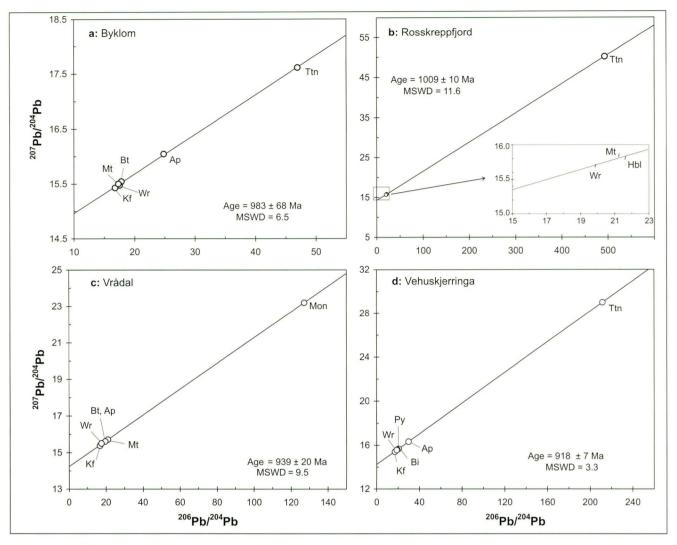


Fig. 5. Internal Pb-Pb isochrons. The circles exaggerate the actual size of the error ellipses. Isochrons are calculated using regression model 2 of Isoplot (Ludwig 2000).

granite yields a better-fitted reference line (MSWD=3.3, Fig. 5d) and an age of 918 ± 7 Ma, which is assumed to represent its emplacement age.

Discussion

Timing of Sveconorwegian granitic magmatism

The present age data (Table 3) are summarized in Fig. 6, which also includes published U-Pb and Pb-Pb ages or ranges of ages for Sveconorwegian magmatic rocks from adjacent parts of South Norway. The compilation of published data in Fig. 6 indicates that 'post-tectonic' granites from across South Norway concentrate in the period 920-950 Ma, which also includes the emplacement of anorthosite, charnockite, and granite in Rogaland (Pasteels et al. 1979) and granites in Caledonian basement windows and the Western Gneiss Region (Corfu 1980). Of the 11 granites dated in the present study, five were emplaced within this age interval (Tovdal, Herefoss, Vrådal, Vehuskjerringa, Bessefjell), and two other intrusions (Høvring and Sæbyggjenut) have age uncertainty ranges extending into

this period, although their nominal ages are older. The emplacement of the juvenile Tovdal granite at 940 Ma indicates that mafic magmas were ponded in the lower crust at this time. Although the Tovdal granite is the only known example in the region of a late Sveconorwegian granite with a juvenile geochemical signature, the presence of Group 1 granites containing a well-defined mantle-derived component in all sectors of South Norway suggests that the mafic 'underplating' event was of regional importance.

By contrast, the granites from the Rogaland-Vest Agder sector dated in this study, and possibly the Høvring granite from the southwestern part of the Telemark sector, yield emplacement ages between the main group of post-tectonic granites and the age of the synorogenic granites of the Feda suite. A granitic intrusion from Jølster in the Western Gneiss Region dated by Skår (1998) also falls within this interval. The Grimstad granite in the Bamble sector has been dated at 989 \pm 9 Ma by U-Pb on zircons (Kullerud & Machado 1991), but insufficient data have been published for the significance of this date to be evaluated. Onset of Group 1

	Ages (Ma) Concordia			Intercept ages				M	e		MSWD Comment	
Sample	Sector		2σ	Upper	+2 σ	-2 σ	Lower ¹	2 σ		2 σ		
Group 1 and 3 granites												
Tovdal	Т	940	10	947							0.15	
					21	17	[250]	[250]			1.18	
Herefoss	В			920	16	27	[250]	[250]			1.5	
Høvring	Т			971	63	34	[250]	[250]			0.98	
5				2082	340	200	[971]	[60]				Single, inherited grain
Vrådal	Т								939	20	9.5	Model 2 age
Vehuskjerringa	Т								918	7	3.3	Model 2 age
Sæbyggjenut	RVA			959	50	32	[250]	[250]			1.7	
Rosskreppfjord	RVA			1036	23	22	416	+39/-44			0.53	
		1020	13								10.2	
									1009	10		Model 2 age
Byklom	RVA			979	9	12					0.96	Negative lower intercept
				970	14	18	[250]	[250]			1.7	
									983	68	6.5	Model 2 age
Group 2 granites												
Bessefjell	Т			940	19	19					1.7	
Gunnarstul	Т			1133	6	7					1.3	Lower intercept undefined
				1134	21	21	[250]	[250]			5.3	
Otternes	Т			1233	90	90	444	180			4.4	Model 2 age

Table 3. Summary of geochronological results.

: Lower intercepts ages given in [square brackets] are forced lower intercepts.

granitic magmatism west of the Mandal - Ustaoset shear zone as early as c. 1036 Ma indicates that this region has seen a transition from a shortening to an anorogenic (extensional ?) tectonic regime within c. 15 Ma after the Feda magmatism at c. 1050 Ma.

Sources of inherited zircons

Except for one Early Proterozoic zircon in the Høvring granite and the dominantly inherited population in the Bandak granite, apparently xenocrystic cores do not give ages significantly different from zircons without visible cores (Herefoss, Sæbyggjenut Figs. 2,3). This observation indicates that most of the cores observed formed during early crystallization of the magma itself, or that they lost all radiogenic lead while residing in the granitic magma. The source of the single, old zircon in the Høvring granite cannot be positively identified, but it should be noted that the age of the TIB granitoids would fall within its very wide uncertainty range. The source of inherited zircons in the Bandak granite must have been rocks of c. 1500 Ma age, i.e. of the same age as the rhyolite of the Rjukan Group of the Telemark supracrustal sequence (Dahlgren et al. 1990; Sigmond 1998). The Bandak granite intruded metarhyolite which has not yet been dated, and it is locally rich in xenoliths of metarhyolite (Appendix 1). The presence of abundant, c.1500 Ma zircons in the granite suggests that the country rocks are equivalents of the c. 1500 Ma Rjukan Group metarhyolite, rather than the c.1150 Ma rhyolite of the Bandak Group (Dahlgren et al. 1990, Laajoki et al. 2000).

Age and significance of the Group 2 granites

The Group 2 granites can be divided into an older and a younger group. The 940 Ma Bessefjell granite is coeval with the main group of post-tectonic Group 1 granites. The Gunnarstul and Otternes granites are much older; Gunnarstul is coeval with the anorogenic Gjerstad suite augen gneisses (Bingen & van Breemen 1998) and the imprecise age of the Otternes granite overlaps both these rocks and the younger, c. 1150 Ma volcanism in Telemark (Dahlgren et al. 1990, Laajoki et al. 2000). The Otternes granite has a distinct foliation, which may have been formed in the same tectonic event that formed the gneissic foliation in the c.1150 Ma Gjerstad suite augen gneiss intrusions in the Bamble and Telemark sectors. The Gunnarstul granite lacks this foliation, which may suggest that it was emplaced after the cessation of this tectonic event, or that Sveconorwegian deformation was not pervasive in the eastern part of the Telemark sector.

The wide range of ages for the Group 2 granites indicates that the granitic magmas with a distinct Group 2 geochemical signature did not form in a separate event. Sr, Nd and Pb isotope data suggest collectively that Group 2 granites plot on a mixing line between a juvenile, Sveconorwegian component and a Mid Proterozoic crustal component with highly elevated Rb-Sr ratio (Andersen et al. 2001a). The trace element and isotopic properties of this component resemble both the c. 1500 Ma Rjukan group rhyolite (Menuge & Breweer 1996, Brewer & Menuge 1998) and the 1476 Ma Tinn granite (Andersen et al. 2001a, 2002a), and the presence of Group 2 granites in parts of the Telemark

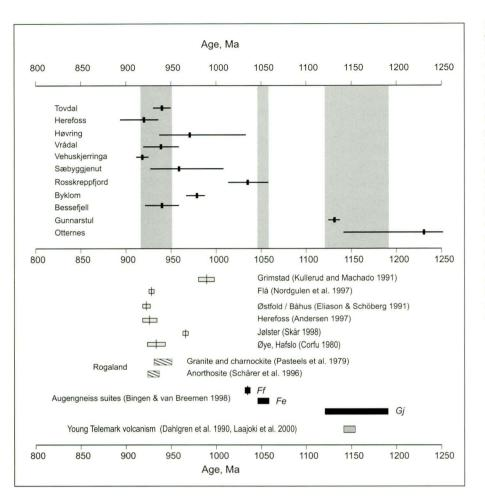


Fig. 6. Summary of geochronologic data from present study, compared to published data. Upper part of figure contains data from present study, given as recommended age $\pm 2\sigma$ (Table 3). Shaded fields represent the time of emplacement of main suite of post-tectonic granites (see text), and of orogenic Feda and anorogenic Gjerstad suite augen gneisses (Bingen & van Breemen 1998). Lower part of the figure summarizes published age data of mid- to late Sveconorwegian igneous rocks from South Norway (including relevant data from basement windows in the Caledonides and from the Western Gneiss Region). The data are given as either 'boxplots' with mean age and $\pm 2\sigma$ confidence interval, where such are available, or as bars indicating total duration of magmatic event. Abbreviations: Ff: Fennefoss augen gneiss (Telemark sector), Fe: Feda suite augen gneiss, and Gi: Gjerstad suite augen gneiss.

sector suggests the existence of deep crustal protoliths of similar chemistry at the time of granitic magmatism.

Tectonic setting

The main event of granite emplacement in the Telemark sector is contemporaneous both with emplacement of large granitic batholiths in the Kongsberg sector (Flå granite) and the area east of the Oslo rift (Østfold / Båhus granite) and with emplacement of granite/charnockite, mafic rocks and anorthosite in Rogaland. Deep crustal melting and emplacement of granitic intrusions throughout south Norway in this period appears to be associated with mafic underplating. On the other hand, the parent magma of the Rogaland anorthosite is assumed to have formed by partial melting of mafic protoliths in the deep crust, without the participation of juvenile, mantle-derived magma (Schärer et al. 1996, Schiellerup et al. 2000).

A common interpretation in orogenic belts is to link post-orogenic plutons to orogenic collapse and decompressional melting (England & Houseman 1988). Such a hypothesis has also been suggested for the generation of post-Sveconorwegian granites in South Norway (Eliasson 1992), but independent evidence for orogenic collapse was not presented. Such data now appear to exist. One line of evidence is provided by the shear zone separating the Bamble and Telemark sectors (Fig. 1). Structural observations across this shear zone demonstrate that it initiated as a toptoward-NW shortening shear around 1090 Ma (Andresen & Bergundhaugen 2001), followed by top-toward-SE extensional shearing and crustal thinning. Another line of evidence in support of collapse of the Sveconorwegian orogen exists in southern Sweden. There, exhumation of eclogite, dated at c. 970 - 956 Ma, has been linked to late-/post-orogenic collapse by Möller (1998, 1999). Thus, temporal and spatial links between extension and post-orogenic granites exist. The juvenile component in some of the granites also suggests that crustal thinning, rather than crustal thickening, is a likely mechanism for magma-generation in the deep crust.

Conclusions

New SIMS U-Pb data on zircons from Sveconorwegian granites from South Norway confirm the existence of an event of granitic magmatism across the region at 920 to 950 Ma. The emplacement of juvenile, mantle-derived material into the crust in this period is demonstrated by the 940 Ma Tovdal granite and by the presence of distinct, mantle-derived components in the other granites. In the western part of South Norway (west of the Mandal-Ustaoset shear zone), this mag-

matism started earlier, possibly as early as c. 1030 Ma, and was of longer duration. Granites formed in this event include both intrusions with normal trace element distributions (Group 1 of Andersen et al. 2001a) and intrusions with distinct, negative Sr concentration anomalies and high initial ⁸⁷Sr/⁸⁶Sr ratios (Group 2 granites of Andersen et al. 2001a). The 'low Sr' granites thus reflect the presence in the deep crust of a protolith of suitable composition (e.g. rocks related to the c. 1500 Ma metarhyolite of the Rjukan Group) and not the existence of a separate event of granitic magmatism. Group 2 granites also formed much earlier (before 1120 Ma), however, simultaneous with emplacement of anorogenic granite of the Gjerstad augen gneiss suite. This conclusion suggests that granites with a Group 2 geochemical signature could form in the region whenever mafic, mantlederived magmas came into contact with suitable protoliths in the lower crust. The emplacement of mafic magmas into the crust and the resulting anorogenic granitic magmatism is most likely related to extensional tectonic events, one of which may have been of regional extent in South Norway (the 'Gjerstad augen gneiss event'), the other an orogenwide event of late-/post-orogenic collapse.

The present study gives a somewhat two-sided impression of the importance of inherited zircons in these granites. Whereas one of the granites studied is totally dominated by inherited zircons, to the extent that its emplacement age cannot be determined from the SIMS data obtained, apparent xenocrystic cores in other granites have ages indistinguishable from the bulk of the zircon populations. This may suggest that the cores formed at an early stage of the crystallization history of the magma itself, or that their U-Pb system was totally reset in the magma. Spatially resolved Hf isotope data by laser ablation ICPMS are needed to distinguish between these two mechanisms.

Acknowledgments

This study has been supported by the Norwegian Research Council (grants no.1105774/410 and 128157/410 to T.A., and a visiting scientist fellowship to A.G.S.). The Nordsim laboratory is funded by the joint Nordic research councils and the Swedish Museum of Natural History. Analytical assistance by Gunborg Bye-Fjeld, Toril Enger, Martin Whitehouse, Trine-Lise Knudsen, Torbjörn Sunde, Jessica Vestin and Kjerstin Lindén is gratefully acknowledged. Thanks go to Fernando Corfu, Geert-Jan de Haas and Ellen Sigmond for their critical comments and helpful suggestions on the manuscript. Nordsim contribution no.73.

References

- Åhäll, K.-I. & Larson, S.Å. 2000: Growth-related 1.85-1.55 Ga magmatism in the Baltic Shield; a review addressing the tectonic characteristics of Svecofennian, TIB 1-related, and Gothian events. *Geologiska Föreningens i Stockholm Förhandlingar 122*, 193-206.
- Andersen, T. 1997: Radiogenic isotope systematics of the Herefoss granite, South Norway: an indicator of Sveconorwegian (Grenvillian) crustal evolution in the Baltic Shield. *Chemical Geology* 135, 139-158.
- Andersen, T. 2002: Correction of common-lead in U-Pb analyses that do not report ²⁰⁴Pb. *Chemical Geology*, (in press).

Andersen, T. & Knudsen, T.L. 2000: Crustal contaminants in the Permian

Oslo Rift, South Norway: constraints from Precambrian geochemistry. *Lithos 53*, 247-264.

- Andersen, T., Hagelia, P. & Whitehouse, M.J. 1994: Precambrian multistage crustal evolution in the Bamble sector of south Norway: Pb isotopic evidence from a Sveconorwegian deep-seated granitic intrusion. *Chemical Geology (Isotope Geoscience Section.)* 116, 327-343.
- Andersen, T., Maijer, C. & Verschure, R.H. 1995: Metamorphism, provenance ages and source characteristics of Precambrian clastic metasediments in the Bamble sector, southern Norway. *Petrology 3*, 321-339. (English translation from the Russian journal 'Petrologija', Academy of Sciences, Moscow.)
- Andersen, T., Andresen, A. & Sylvester, A.G. 2001a: Nature and distribution of deep crustal reservoirs in the soutwestern part of the Baltic Shield: Evidence from Nd, Sr and Pb isotope data on late Sveconorwegian granites. *Journal of the Geological Society, London* 158, 253-267.
- Andersen, T., Griffin, W.L., Jackson, S.E. & Knudsen, T.-L. 2001b: Timing of mid-Proterozoic calcalkaline magmatism across the Oslo Rift: Implications for the evolution of the southwestern margin of the Baltic Shield. *Geonytt 2001(1)*, 25.
- Andersen, T., Andresen, A. & Sylvester, A.G. 2002a: The age of the Tinn granite, Telemark, south Norway, and its relationship to the metarhyolites of the Rjukan group. *Norges geologiske undersøkelse*, *Bulletin 440*, 19-26.
- Andersen, T., Griffin, W.L. & Pearson, N.J. 2002b: Crustal evolution in the SW part of the Baltic Shield: the Hf isotope evidence. *Journal of Petrology* 43, 1725-1747.
- Andresen, A. & Bergundhaugen, Å. 2001: The Nesland-Nelaug shear zone: a high-temperature reverse fault reactivated as an extensional (low temperature) shear zone/fault. *Geonytt 2001 (1)*, 27.
- Bergundhaugen, Å. 2002: Et studium av den tektnonometamorfe utviklingen av grensen mellom Bamble- og Telemarksektorene, ved Neslandsvatn. Unpubli. Cand. Scient. thesis, University of Oslo, 118 pp.
- Bingen, B., Birkeland, A., Nordgulen, Ø. & Sigmond, E.M.O. 2001: Correlation of supracrustal sequences and origin of terranes in the Sveconorwegian orogen of SW Scandinavia: SIMS data on zircon in clastic metasediments. *Precambrian Research* 108, 293-318.
- Bingen, B., Demaiffe, D., Hertogen, J., Weis, D. & Michot, J. 1993: K-rich calc-alkaline augen gneisses of Grenvillian age in SW Norway: Mingling of mantle-derived and crustal components. *Journal of Geology* 101, 763-778.
- Bingen, B. & van Breemen, O. 1998: Tectonic regimes and terrane boundaries in the high-grade Sveconorwegian belt of SW Norway inferred from U-Pb zircon geochronology and geochemical signature of augen gneiss suites. *Journal of the Geological Society, London 155*, 143-154.
- Birkeland, A., Sigmond, E.M.O., Whitehouse, M.J. & Vestin, J. 1997: From Archean to Proterozoic on Hardangervidda, south Norway. (Extended abstract.) Norges geologiske undersøkelse Bulletin 433, 4-5.
- Brewer, T.S. & Menuge, J.F. 1998: Metamorphic overprinting of Sm-Nd isotopic systems in volcanic rocks: The Telemark Supergroup, southern Norway. *Chemical Geology* 45, 1-16.
- Corfu, F. 1980: U-Pb and Rb-Sr systematics in a polyorogenic segment of the Precambrian shield, central Southern Norway. *Lithos* 13, 305-323.
- Dahlgren, S.H., Heaman, L. & Krogh, T.E., 1990: Geological evolution and U-Pb geochronology of the Proterozoic central Telemark area, Norway (abstract). *Geonytt 17(1)*, 38.
- Dons, J.A. 1960: Telemark supracrustals and associated rocks. In: O. Holtedahl (ed.), *Geology of Norway*. Norges geologiske undersøkelse 208, 49-58.
- Dons, J.A. & Jorde, K. 1978. Geologisk kart over Norge, berggrunnskart Skien; 1:250,000. Norges geologiske undersøkelse, Trondheim.
- Elders, W.A. 1963: On the form and mode of emplacement of the Herefoss granite. *Norges geologiske, undersøkelse 214*, 1-52.
- Eliasson, T. 1992: Magma genesis and emplacement characteristics of the peraluminous Sveconorwegian Bohus granite, SW Sweden.

Geologiska Föreningens i Stockholm Förhandlingar 114,452-455.

- Eliasson, T. & Schöberg, H. 1991: U-Pb dating of the post-kinematic Sveconorwegian (Grenvillian) Bohus granite, SW Sweden: Evidence of restitic zircon. *Precambrian Research* 51, 337-350.
- England, P. & Houseman, G.A. 1988: The mechanics of the Tibetan Plateau. *Philosophical Transactions of the Royal Society of London A326*, 301-320
- Falkum, T. 1998: The Sveconorwegian magmatic and tectonometamorphic evolution of the high-grade Proterozoic Flekkefjord complex, south Norway. Norges geologiske undersøkelse Bulletin 434, 5-33.
- Gaàl, G. & Gorbatschev, R. 1987: An outline of the Precambrian evolution of the Baltic Shield. *Precambrian Research* 35, 15-52.
- Haas, G.J.L.M.de 1992: Source, evolution, and age of coronitic gabbros from the Arendal-Nelaug area, Bamble, southeast Norway. Ph.D. Thesis, University of Utrecht, Utrecht, The Netherlands.
- Haas, G.J.L.M.de 1997: Proterozoic gabbroic intrusions from SE Norway: Evidence for interaction between asthenospheric and metasomatized lithospheric mantle. 7th Annual V.M. Goldschmidt Conference. Contribution No. 921, Lunar and Planetary Institute, Houston, USA, pp. 57.
- Haas, G.J.L.M.de, Andersen, T. & Vestin, J. 1999: Application of detrital zircon geochronology to assembly of a Proterozoic terrain - an example from the Baltic Shield. *Journal of Geology 107*, 569-586.
- Hagelia, P. 1989: Structure, metamorphism and geochronology of the Skagerrak shear belt, as revealed by studies in the Hovdefjell-Ubergsmoen area, south Norway. Unpubl. Cand. Scient thesis, University of Oslo, 236 pp.
- Jacobsen, S.B. & Heier, K.S. 1978: Rb-Sr isotope systematics in metamorphic rocks, Kongsberg Sector, south Norway. *Lithos* 11, 257-276.
- Killeen, P.G. & Heier, K.S. 1975: Radioelement distribution and heat production in Preambrian granitic rocks, southern Norway. Det Norske Videnskaps-Akademi, Matematisk-Naturvitenskapelig Klasse, Skrifter, Ny serie 35. Universitetsforlaget, Oslo, 32 pp.
- Kleppe, A.V. 1980: Geologiske undersøkelser fra sentrale deler av Telemark med hovedvekt på geokronologi, og kontaktrelasjonen mellom granittisk gneiss og suprakrustalene. Cand. Real. Thesis, University of Oslo, 157 pp.
- Knudsen, T.-L., Andersen, T., Maijer, C. & Verschure, R.H. 1997a: Trace element characteristics and selective elemental depletion during medium- to high-grade metamorphism of Proterozoic rocks from the Bamble Sector, southern Norway. *Chemical Geology 143*, 145-169.
- Knudsen, T.-L., Andersen, T., Whitehouse, M.J. & Vestin, J. 1997b: Detrital zircon ages from southern Norway – implications for the Proterozoic evolution of the southwestern part of the Baltic Shield. *Contributions to Mineralogy and Petrology* 130, 47-58.
- Kullerud, L. & Machado, N. 1991: End of a controversy: U-Pb geochronological evidence for significant Grenvillian activity in the Bamble area, Norway. *Terra Abstracts* 3, 504.
- Laajoki, K., Corfu, F. & Andersen, T. 2000: U-Pb zircon dating of the mesoproterozoic Brunkeberg formation and its bearing on the stratigraphy of Telemark Supracrustals, south Norway. *Goldschmidt 2000*, *Oxford UK, Journal of Conference Abstracts 5(2)*, 611.
- Ludwig, K.R. 2000: Isoplot/Ex version 2.3. A Geochronological Toolkit for Microsoft Excel. Berkeley Geochronology Center, Special Publication No. 1a, Berkeley.
- Menuge, J.F. & Brewer, T.S. 1996: Mesoproterozoic anorogenic magmatism in southern Norway. *Geological Society Special Publication 112*, 275-295.
- Möller, C. 1998: Decompressed eclogites in the Sveconorwegian (-Grenvillian) orogen of SW Sweden: petrology and tectonic implications. *Journal of Metamorphic Geology* 16, 641-656.
- Möller, C. 1999: Sapphirine in SW Sweden: a record of Sveconorwegian (-Grenvillian) late orogenic tectonic exhumation. *Journal of Metamorphic Geology* 17, 127 -141.
- Nordgulen, Ø. 1999: Geologisk kart over Norge, Berggrunnskart HAMAR, M 1:250 000. Norges geologisk undersøkelse, Trondheim.
- Nordgulen, Ø., Tucker, R.D., Sundvoll, B., Solli, A., Nissen, A.L., Zwaan, K.B., Birkeland, A. & Sigmond, E.M.O. 1997: Paleo- to Mesoproterozoic

intrusive rocks in the area between Numedal and Mjøsa, SE Norway. In: Nordgulen, Ø., Padget, P., Robinson, P. & McEnroe, S. (eds.): COPENA conference at NGU, August 18-22, 1997: Abstracts and Proceedings. Norges geologiske undersøkelse Report 97. 131.

- Padget, P. 1990: Tectonic and lithostratigraphic relationships in the Bamble Sector, south Norway: An interpretative view. In: C.F. Gower, T. Rivers & B. Ryan (eds.): *Mid-Proterozoic Laurentia-Baltica*. Special Paper 38. Geological Association of Canada, pp. 307-316.
- Pasteels, P., Demaiffe, D. & Michot, J. 1979: U-Pb and Rb-Sr geochronology of the eastern part of the south Rogaland complex, southern Norway. *Lithos 12*, 199-208.
- Pedersen, S. 1981: Rb-Sr age determination of late Proterozoic granitoids from the Evje area. *Bulletin of the Geological Society of Denmark* 29, 129-143.
- Pedersen, S. & Falkum, T. 1975: Rb-Sr isochrons for the granitic plutons around Farsund, southern Norway. *Chemical Geology* 15, 97-101.
- Pedersen, S. & Konnerup-Madsen, J. 2000: Geology of the Setesdal area, South Norway: Implications for the Sveconorwegian evolution of South Norway. *Bulletin of the Geological Society of Denmark 46*, 181-201.
- Ragnhildstveit, J., Sigmond, E.M.O. & Tucker, R.D. 1994: Early Proterozoic supracrustal rocks west of the Mandal-Ustaoset fault zone, Hardangervidda, South Norway. *Terra Nova 6*, Supplement 2, 15-16.
- Schärer, U., Wilmart, E. & Duschesne, J.-C. 1996: The short duration and anorogenic character of anorthosite magmatism. *Earth and Planetary Science Letters* 139, 335-350.
- Schiellerup, H. Lambert, D.D., Prestvik, T., Robins, B., McBride, J.S., & Larsen, R.B. 2000: Re-Os isotopic evidence for a lower crustal origin of massive-type anorthosites. *Nature* 405, 781-784.
- Sigmond, E.M.O. 1975: Geologisk kart over Norge, Berggrunnskart SAUDA, M 1:250 000. Norges geologisk undersøkelse, Trondheim.
- Sigmond, E.M.O. 1998: Geologisk kart over Norge, Berggrunnskart ODDA, M 1:250 000. Norges geologisk undersøkelse, Trondheim.
- Sigmond, E.M.O., Gjelle, S. & Solli, A. 1997: The Rjukan Proterozoic rift basin, its basement and cover, volcanic, and sedimentary infill, and associated intrusions. (Extended abstract.) Norges geologiske undersøkelse Bulletin 433, 6-7.
- Simonsen, S.L. 1997: Radiogenic isotope systematics of charnockite and retrograded augen gneiss in the Gjeving Complex, South Norway. Cand. Scient. Thesis, University of Oslo, 60 pp.
- Skår, Ø. 1998: The Proterozoic and Early Paleozoic evolution of the southern parts of the Western Gneiss Complex, Norway. Ph.D. Thesis, University of Bergen, Bergen, Norway.
- Stacey, J.S. & Kramers, J.D. 1975: Approximation of terrestrial lead isotope evolution by a two-stage model. *Earth and Planetary Science Letters* 26, 207-221.
- Starmer, I.C. 1985: The evolution of the south Norwegian Proterozoic as revealed by the major and mega tectonics of the Kongsberg and Bamble Sectors. In: A.C. Tobi & J.L.R. Touret, J.L.R. (eds.): *The Deep Proterozoic Crust in the North Atlantic Provinces*. NATO Advanced Study Institute Series, ser. C. D. Reidel Publishing Company, Dordrecht, pp. 259-290.
- Sylvester, A.G. 1964: Geology of the Vrådal granite. *Norsk Geologisk Tidsskrift* 44, 445-482.
- Sylvester, A.G. 1998: Magma mixing, structure, and re-evaluation of the emplacement mechanisms of Vrådal pluton, central Telemark, southern Norway. *Norsk Geologisk Tidsskrift 78*, 259-276.
- Whitehouse, M.J., Claesson, S., Sunde, T. & Vestin, J. 1997: Ion-microprobe U-Pb zircon geochronology of the Archean gneisses from the Gruinard Bay Lewisian Complex, north-west Scotland. *Geochimica et Cosmochimica Acta* 61, 4429-4438.
- Whitehouse, M.J., Kamber, B.S. & Moorbath, S. 1999: Age significance of U-Th-Pb zircon data from early Archaean rocks of west Greenland – a reassessment based on combined ion-microprobe and imaging studies. *Chemical Geology 160*, 201-224.
- Zhou, X.Q., Bingen, B., Demaiffe, D., Liegois, J.-P., Hertogen, J., Weis, D. & Michot, J. 1995: The 1160 Ma old Hidderskog meta-charnockite: implications of this A-type pluton for the Sveconorwegian belt in Vest Agder (SW Norway). *Lithos* 36, 51-66.

Appendix 1

Petrography and field relationships of samples analysed

Sample numbers are taken from Andersen (1997) and Andersen et al. (2001a). Localities are given by UTM coordinates (map datum:WGS84).

Bandak 072196-3 (32VML658849): Fine-grained and weakly foliated, two-feldspar biotite leucogranite, with traces of secondary chlorite and epidote. Zircon and monazite are accessory minerals. The pluton intruded metavolcanic supracrustal rocks, which also occur as xenolithic screens within the intrusion.

Bessefjell 072496-2 (32VML412952): Massive, medium-grained, two-feldspar biotite granite, intruding quartzite and metabasalt of the Telemark Supracrustal sequence. Dated to 904 ± 16 Ma by Rb-Sr (Killeen & Heier 1975, recalculated with λ^{87} Rb=1.42 x10¹¹ a¹).

Byklom 083096-3 (32VML083833): Medium-grained, massive, gray, two-feldspar granite. Titanite and magnetite are minor minerals; pyrite, zircon and allanite are accessory phases.

Gunnarstul 083193-1 (32VMM879073): Fine-grained, massive, twofeldspar biotite granite, with secondary muscovite. The plagioclase is extensively sericitized, and biotite is chloritized. The Gunnarstul granite intruded mafic metavolcanic rocks of the Telemark supracrustal sequence.

Herefoss 107/92 (32VVMK594804): Coarse-grained, foliated, biotitehornblende granite (Andersen 1997). Høvring 082996-2 (32VMK396014) Two-feldspar biotite granite with minor hornblende and accessory titanite, allanite, apatite, pyrite, and zircon. The Høvring (or Høvringsvatn) complex is a composite intrusion, consisting of granite, and younger, monzonitic intrusive facies. Granites in the complex have been dated at 945 \pm 53 by a whole-rock Rb-Sr isochron (Pedersen 1981).

Otternes 072696-2 (32VNL149794): Foliated, two-feldspar leucogranite with minor titanite, biotite, magnetite, and allanite. Intrudes granitic gneiss and quartzite.

Rosskreppfjord 080296-4 (32VLL939463): Coarse-grained, two-feldspar, biotite-hornblende granite with minor titanite and magnetite, and accessory zircon.

Sæbyggjenut 072496-3 (32VML254926): Coarse-grained 'tricolor' biotite - hornblende granite with pink perthite, pale green plagioclase, and clear quartz. Apatite, titanite, magnetite, and pyrite are accessory minerals.

Tovdal 072396-3 (32VML544170): Weakly foliated, biotite-hornblende granite with minor titanite, apatite, magnetite, and fluorite, and accessory allanite and zircon. The Tovdal granite intruded banded gneiss, probably of supracrustal origin.

Vehuskjerringa 072496-1 (32VMM546120): Medium grained biotite granite with magnetite, titanite, and apatite, intruding quartzite, quartz schists, and metabasalt of the Bandak Group.

Vrådal 081696 (32VML740747): Two-feldspar biotite granite intruding granitic gneiss (Sylvester 1964, 1998).